# NOTICE!!

# These documents have been scanned!

Do not place un-scanned documents beneath this notice!

Do not remove this notice from this file!

GPO Jacket No. 560-102 Print Order 61540 Rise Business Services, LLC Job=AZ15 7/9/2019

Box Number= AZ15152

Claim Begin-End: AMC449094-AMC449094

**1 Initial Receipt** 



AZ15152-16 AMC448714-AMC449477

ONE N CENTRAL AVE PHOENIX, AZ 85004 -4427 No: 4084086 Phone: 602-417-9200 Transaction #: 4196084 Date of Transaction: 02/09/2018 CUSTOMER:	<b>United States Department of the Int</b> <b>Bureau of Land Management</b> DIV OF LANDS, MINRLS & ENERG	Receipt
Date of Transaction: 02/09/2018	ONE N CENTRAL AVE PHOENIX, AZ 85004 -4427	
CUSTOMER		
	CUS	TOMER:
GARY STOUT PO BOX 3544 WICKENBURG,AZ 85358-3544 US FEB 14 2018	PO BOX 3544	

LINE #	QTY	DESCRIPTION	REMARKS	UNIT PRICE	TOTAL	
1	1.00	LOCATABLE MINERALS / MINING CLAIMS- NEW,UNADJUD, ONE OR MORE AUTH NOS / NEW MINING CLAIM PROCESSING FEE CASES: AMC449094/\$20.00		- n/a -	20.00	
2	1.00	LOCATABLE MINERALS / MINING CLAIMS- NEW,UNADJUD, ONE OR MORE AUTH NOS / NEW MINING CLAIMS LOCATION FEE <b>CASES:</b> AMC449094/\$37.00		- n/a -	37.00	
3	1.00	LOCATABLE MINERALS / MINING CLAIMS- NEW,UNADJUD, ONE OR MORE AUTH NOS / NEW MINING CLAIMS MAINTENANCE FEE <b>CASES:</b> AMC449094/\$155.00		- n/a -	155.00	
	TOTAL: \$212.00					

	PAYMENT INFORMATION							
1	AMOUNT:	212.00	POSTMARKED:	N/A				
- 67 - 57	TYPE:	CHECK	RECEIVED:	02/08/2018				
	CHECK NO:	24521864984						
		STOUT, GARY PO BOX 3544 WICKENBURG AZ 85358-3544 US						

#### REMARKS

This receipt was generated by the automated BLM Collections and Billing System and is a paper representation of a portion of the official electronic record contained therein.

# NOTICE!!

# These documents have been scanned!

Do not place un-scanned documents beneath this notice!

Do not remove this notice from this file!

GPO Jacket No. 560-102 Print Order 61540 Rise Business Services, LLC Job=AZ15 7/9/2019

Box Number= AZ15152

## 

Claim Begin-End: AMC449094-AMC449094

2 Correspondence



AZ15152-16 AMC448714-AMC449477

# NO DOCUMENTS FOUND

NO DOCUMENTS FOUND NO DOCUMENTS FOUND

# NOTICE!!

# These documents have been scanned!

Do not place un-scanned documents beneath this notice!

Do not remove this notice from this file!

GPO Jacket No. 560-102 Print Order 61540 Rise Business Services, LLC Job=AZ15 7/9/2019

Box Number= AZ15152

Claim Begin-End: AMC449094-AMC449094

3 Transfers



AZ15152-16 AMC448714-AMC449477

# NO DOCUMENTS FOUND

NO DOCUMENTS FOUND NO DOCUMENTS FOUND

# NOTICE!!

# These documents have been scanned!

Do not place un-scanned documents beneath this notice!

# Do not remove this notice from this file!

GPO Jacket No. 560-102 Print Order 61540 Rise Business Services, LLC Job=AZ15 7/9/2019

Box Number= AZ15152

### 

Claim Begin-End: AMC449094-AMC449094

**4 Annual Filings** 



AZ15152-16 AMC448714-AMC449477

Run Date/Time: 7/11/2019

#### **DEPARTMENT OF THE INTERIOR BUREAU OF LAND MANAGEMENT** MINING CLAIMS MC Maintenance Fees Paid Through the BLM Pay Portal (by Date Paid)

#### CBS Receipt: 4470697

Agency Tracking ID: 1559337840 Assessment Year: 2020 Paid On: 5/31/2019

Printed For Lead File # AMC449094

Number of BLM Serial Nr: 2 Total Amount Paid: \$310.00

Claim Name	BLM Serial No	Lead File No	Amount Paid
SUPER COOP	AMC449094	AMC449094	\$155.00
MONTE CRISTO # 1	AMC453816	AMC453816	\$155.00

Page 44 Of 61

**United States Department of the Interior Bureau of Land Management** BUSINESS & SUPPORT SVCS DIV ONE N CENTRAL AVE SUITE 800 PHOENIX, AZ 85004 -4427 Phone: 602-417-9200

Receipt

No:

4470697

Transaction #: 4590609 Date of Transaction: 05/31/2019

CUSTOMER:

GARY STOUT 1403 N TEGNER ST WICKENBURG,AZ 85390 US

LINE #	QTY	DESCRIPTION	REMARKS	UNIT PRICE	TOTAL
1	1.00	LOCATABLE MINERALS / MINING CLAIMS- NOT NEW-UNADJUD,ONE AUTH NO. ONLY / MINING CLAIM MONEY RECEIVED CASES: AMC453816/\$310.00		- n/a -	310.00
			TOTA	AL:	\$310.00

		PAYMENT INFORMATION				
NOTE: It	tems will appear on o	credit card statement as "BLM O Mining	g Claim".			
1 AMOUNT: 310.00 POSTMARKED: N/A						
	TYPE:	CREDIT CARD	RECEIVED:	05/31/2019		
s	NAME:	GARY STOUT 1403 N TEGNER ST WICKENBURG AZ 85390 US				
		XXXXXXXXXXXX9256	AUTH CODE:	017119		
	NAME ON CARD:	GARY STOUT				
	SIGNATURE:	INTERNET				

#### REMARKS

This receipt was generated by the automated BLM Collections and Billing System and is a paper representation of a portion of the official electronic record contained therein.

7/11/2019

#### DEPARTMENT OF THE INTERIOR BUREAU OF LAND MANAGEMENT MINING CLAIMS (MASS) Serial Register Page

Run Date/Time: 6/3/2019 13:01 PM Page 1 Of 1 01 05-10-1872;017STAT0091;30USC26,28,34 **Total Acres** Serial Number Case Type 384101: LODE CLAIM 20.66 AMC449094 Claim Name: SUPER COOP Case Disposition: ACTIVE Lead File Number Required Maintenance Fee: \$155.00 AMC449094 Name & Address Interest Relationship STOUT GARY CLAIMANT PO BOX 3544 WICKENBURG, AZ 85358-3544 BLM PHOE D County / State District NIX. ARIZONA in COUNTY, AZ YAVAPAI PHOENIX DO Mer Twp Rng Sec Subdivision N ÷. 14 0080N 0030W 004 NE SE GE 15 Code Action Text **Action Remarks** Act Date **Receipt Number** 403 LOCATION DATE 01/15/2018 395 RECORDATION NOTICE RECD 1 4084086 02/08/2018 MAINTENANCE FEE PAYMENT 782 2020:\$155 4470697 05/31/2019 EVID OF ASSMT FILED 2018 12/04/2018 480 4327527 SMALL MINER CERT FILED 483 2019 06/28/2018 2018 NOTICE OF INTENT TO HOLD 481 4199940 06/28/2018 NOTICE OF INTENT TO HOLD 481 2018 4098745 02/26/2018 LOCATION YEAR / MAINTENAN 02/08/2018 484 2018;\$155 4084086 501 ACCT ADV IN LEAD FILE AMC449094: 02/08/2018 01/26/2018 404 COUNTY RECORDATION 2018-0004443;

Line Nr

Remarks

PAID 5-31-19 \$310 FOR BOTH CLAIMS PAID \$10, MORE EACH BY POSTAL MONEY ORDER TOTAL \$330

SEE HIGHLIGHTS

NO WARRANTY IS MADE BY BLM FOR USE OF THE DATA FOR PURPOSES NOT INTENDED BY BLM

United States Department of the Interior Bureau of Land Management	Receipt		
DIV OF LANDS, MINRLS & ENERGY ONE N CENTRAL AVE PHOENIX, AZ 85004 -4427 Phone: 602-417-9200	No:	4514716	
Transaction #: 4635297 Date of Transaction: 07/24/2019		4	
CUSTOMER:			
GARY STOUT PO BOX 3544 WICKENBURG,AZ 85358-3544 US			

LINE #	QTY	DESCRIPTION	REMARKS	UNIT PRICE	TOTAL
1	1.00		ADDITIONAL FEES	- n/a -	20.00
			TOTA	AL:	\$20.00

		PAYMENT INFORMATION		
1	AMOUNT:	10.00	POSTMARKED:	N/A
	TYPE:	CHECK	RECEIVED:	07/23/2019
	CHECK NO:	25676990190		
		STOUT, GARY PO BOX 3544 WICKENBURG AZ 85358-3544 US		
2	AMOUNT:	10.00	POSTMARKED:	N/A
	TYPE:	CHECK	RECEIVED:	07/23/2019
	CHECK NO:	25676990201		
		STOUT, GARY PO BOX 3544 WICKENBURG AZ 85358-3544 US		

## REMARKS

This receipt was generated by the automated BLM Collections and Billing System and is a paper representation of a portion of the official electronic record contained therein.

https://ilmocop0ap933.blm.doi.net/cgibin/cbsp/zorder

Form 3830-4 (January 2017)

#### UNITED STATES DEPARTMENT OF INTERIOR BUREAU OF LAND MANAGEMENT

#### AFFIDAVIT OF ANNUAL ASSESSMENT WORK

FORM APPROVED OMB NO.: 1004-0114 Expires: January 31, 2020 446520

449 194

WHEN RECORDED, MAIL DOCUMENT TO:

NAME: Gary Stout

ADDRESS: PO Box 3444

CITY, STATE, ZIP: Wickenburg, Arizona 85358-3544

FOR COUNTY RECORDER'S USE

No. of Claims	1	

x \$10/claim

Total due BLM \$ \$10.00 15.00

2018

#### TO ALL WHOM IT MAY CONCERN:

The undersigned certifies that at least \$100 per claim was expended for development, labor and improvements, or equivalent value added, as the annual assessment work for the assessment year ending September 1, 2019 for the following contiguous unpatented mining claim(s), located in the County of Maricopa \_\_\_\_\_\_, in the State of Arizona

BLM Serial No.	Name of Claim	Tp Exa	Rg ample: 13	Sec N 5E 14	Mer MDM	County Recordation Book and Page No.	Co. Recording Date
AMC446520	Domingo's Gold # 5	7N	4W	24	14GSM	20170959370	12/28/2017
						HOENIX.	20
						A LA	C
						ANIZONA	

132

(Continued on page 2)

2. Type of labor and improvements (specify what was done and give the total value for that labor and improvement to show at least \$100 for each claim). If a geological, geochemical, or geophysical survey was performed, as per 30 U.S.C. 28-1, reference the title of the report of survey, give cost and date of the survey and report, and indicate it was filed with the County Recorder:

Description of Work Performed	Value of Work Performed	Date Work Was Performed
Cleared brush on roadway, errosin control work on roadway	\$130.00	11-16-2018
Hauled off trash from campers and target shooters		10 2010

3. Name and mailing address of each person who performed the labor and improvements:

Name (please print) Gary Stout	Current Mailing Address (please print) PO Box 3444 Wickenburg, Arizona 85358-3544	M 19		
		N20		
	× <u>.</u>	Sic		
·				
		୍ର୍ବି		

4. Name and mailing address of each person who holds and claims the subject mining claim(s) for the valuable minerals contained therein. Be sure to indicate if there is a change of address:

Name (please print) Gary Stout	Current Mailing Address (please print) PO Box 3444 Wickenburg, Arizona 85358-3544				
	· · · · · · · · · · · · · · · · · · ·				

5. The undersigned testifies that on the date of <u>NON 16</u><sup>TH.</sup>, 20<u>16</u>, all monuments required by law were erected upon the subject claim(s), and all notices required by law were posted on the subject claim(s) or copies thereof were in place, and at said date, each corner monument bore or contained

(Continued on page 3)

markings sufficient to appropriately designate the corner of the claim to which it pertains and the name of the claim(s).

I hereby certify under penalty of perjury under the laws of the State of Arizona that the foregoing statements are true and correct:

Date: 11-30-18

(Signature of person responsible for above statement)

Title 18 U.S.C. 1001 and 43 U.S.C. 1212 make it a crime for any person knowingly and willfully to make to any department or agency of the United States any false, fictitious or fraudulent statements or representations as to any matter within its jurisdiction.

Notary Block SUBSCRIBED AND SWORN TO before me, this Novembe day of Signature of Affiant **Notary Publi** Title: Maricopa County, Arizona W Comm. Expires 07-23-2022 Commission No. 550527 My Commission Expires:

#### INSTRUCTIONS

- 1. This is an optional form that may be used to satisfy the requirements for the Bureau Land Management (BLM) under the provisions of 43 U.S.C. §1744 and 30 U.S.C. §28-28d and the regulations thereuser (43 GFR part 3835). Since local and State laws may vary, you should contact your local and State gencies where the claims are located to ensure all applicable laws and requirements are satisfied.
- 2. The claimant(s) must fill in the date in paragraph 1 for the applicable assessment year and the county and state where the claims are located.
- 3. All claim names, BLM serial numbers, legal descriptions, and original county recording information must be listed for the claims pertaining to this assessment notice.
- 4. The claimant(s) must complete paragraph 2 listing all labor or improvements which was performed on or did benefit the subject mining claims. The value and date of the labor or improvements must also be listed. The total amount of labor or improvements can be listed, but the total expenditure must equal at least \$100 for each claim.
- 5. The names and current mailing addresses of the person(s) performing the labor shall be listed in paragraph 3.
- 6. The name and current mailing address of each owner (claimant) of the claims shall be listed in paragraph 4. The mailing address shall be the owner's address and not the address of an agent or anyone representing the claimant. Be sure to note if there has been a change of address.
- 7. Paragraph 5 shall be completed to show the date it was verified that all monuments required by law were properly erected, all notices were posted, and that corners were appropriately designated for all claims listed.
- 8. An exact legible reproduction or duplicate (other than microfilm or other electronic media) of this affidavit or another type of affidavit of assessment work that you file or will file in the county where each claim is located, must be filed with the BLM on or before December 30 of the calendar year in which the assessment year ends. For mill or tunnel sites, a separate notice of intent to hold must be filed with the BLM on or before December 30. Requirements for filing a notice of intent to hold can be found at 43 CFR 3835.33.
- 9. A processing fee of \$10 for each claim listed must be remitted to the BLM along with this or any other affidavit of assessment work.

Form 3830-4 (January 2017)

#### UNITED STATES DEPARTMENT OF :== INTERIOR BUREAU OF LAND

#### AFFIDAVIT OF ANNUAL ASSESSMENT WORK

FORM APPROVED OMB NO.: 1004-0114 Expires: January 31, 2020

#### WHEN RECORDED, MAIL DOCUMENT TO:

NAME: Gary Stout

ADDRESS: PO Box 3444

CITY, STATE, ZIP: \_\_\_\_ Wickenburg, Arizona 85358-3544

#### FOR COUNTY RECORDER'S USE

No. of Claims<sup>1</sup>

x \$10/claim

Total due BLM \$ 10.00 15.00

#### TO ALL WHOM IT MAY CONCERN:

1. The undersigned certifies that at least \$100 per claim was expended for development, labor and improvements, or equivalent value added, as the annual assessment work for the assessment year ending September 1, 2019 for the following contiguous unpatented mining claim(s), located in the County of Yavapai \_\_\_\_\_\_, in the State of Arizona

BLM Serial No. Name of Claim		Tp Rg Sec Mer Example: 13N 5E 14 MDM				County Recordation Book and Page No.	Co. Recording Date	
AMC 449094	Super Coop	8N	8N 3W	4	14GSM	2018-0004443	1/26/2018	
· · · · · · · · · · · · · · · · · · ·								
····								
· · · · · · · · · · · · · · · · · · ·						PHOENIX.	3	
						DEC -	AREC	
						A L R R	AB	
			. 			A SI F	5	

(Continued on page 2)

2. Type of labor and improvements (specify what was done and give the total value for that labor and improvement to show at least \$100 for each claim). If a geological, geochemical, or geophysical survey was performed, as per 30 U.S.C. 28-1, reference the title of the report of survey, give cost and date of the survey and report, and indicate it was filed with the County Recorder:

Description of Work Performed	Value of Work Performed	Date Work Was Performed
Brush removal from road, erosion control on roadway to claim	\$180.00	11-18-2018
		1.10 2010
	· · · · · · · · · · · · · · · · · · ·	

3. Name and mailing address of each person who performed the labor and improvements:

Name (please print) Gary Stout		Current Mailing Address (please print) PO Box 3444 Wickenburg, Arizona 85358-3544
	<u></u>	

4. Name and mailing address of each person who holds and claims the subject mining claim(s) for the valuable minerals contained therein. Be sure to indicate if there is a change of address:

Name (please print) Gary Stout	Current Mailing Address (please print)	
	PO Box 3444 Wickenburg, Arizona 85358-3544	•
		<u> </u>
		<u> </u>
		<u> </u>
		4
		<u> </u>
		(

5. The undersigned testifies that on the date of <u>NON. 18</u><sup>TH.</sup>, 20<u>18</u>, all monuments required by law were erected upon the subject claim(s), and all notices required by law were posted on the subject claim(s) or copies thereof were in place, and at said date, each corner monument bore or contained

markings sufficient to appropriately designate the corner of the claim to which it pertains and the name of the claim(s).

I hereby certify under penalty of perjury under the laws of the State of Arizona that the foregoing statements are true and correct:


Signature of person responsible for above statement) Date: 11-30-18

Title 18 U.S.C. 1001 and 43 U.S.C. 1212 make it a crime for any person knowingly and willfully to make to any department or agency of the United States any false, fictitious or fraudulent statements or representations as to any matter within its jurisdiction.

Notary Block		,
SUBSCRIBED AND SWORN TO before me, this _30 day of Novem	sher	20_18
By: A (Signature of Affiant)		
Title:Notony	(And the second s	Mary Jo Bentley Notary Public
My Commission Expires: 23 22		Maricopa County, Arizona My Comm. Expires 07-23-2022 Commission No. 550527

#### **INSTRUCTIONS**

- 1. This is an optional form that may be used to satisfy the requirements for the Bureau o Hand Management (BLM) under the provisions of 43 U.S.C. §1744 and 30 U.S.C. §28-28d and the regulations the feunder (43 CFR part 3835). Since local and State laws may vary, you should contact your local and State agencies where the claims are located to ensure all applicable laws and requirements are satisfied. U 170
- 2. The claimant(s) must fill in the date in paragraph 1 for the applicable assessment year and the county and state where the claims are located.
- 3. All claim names, BLM serial numbers, legal descriptions, and original county recording information must be listed for the claims pertaining to this assessment notice.
- 4. The claimant(s) must complete paragraph 2 listing all labor or improvements which was performed on or did benefit the subject mining claims. The value and date of the labor or improvements must also be listed. The total amount of labor or improvements can be listed, but the total expenditure must equal at least \$100 for each claim.
- 5. The names and current mailing addresses of the person(s) performing the labor shall be listed in paragraph 3.
- 6. The name and current mailing address of each owner (claimant) of the claims shall be listed in paragraph 4. The mailing address shall be the owner's address and not the address of an agent or anyone representing the claimant. Be sure to note if there has been a change of address.
- 7. Paragraph 5 shall be completed to show the date it was verified that all monuments required by law were properly erected, all notices were posted, and that corners were appropriately designated for all claims listed.
- 8. An exact legible reproduction or duplicate (other than microfilm or other electronic media) of this affidavit or another type of affidavit of assessment work that you file or will file in the county where each claim is located, must be filed with the BLM on or before December 30 of the calendar year in which the assessment year ends. For mill or tunnel sites, a separate notice of intent to hold must be filed with the BLM on or before December 30. Requirements for filing a notice of intent to hold can be found at 43 CFR 3835.33.
- 9. A processing fee of \$10 for each claim listed must be remitted to the BLM along with this or any other affidavit of assessment work.







BLM I NORTH CENTRAL ANE. SUITE 800 PHOENIX, AZ. 85004-4427

8500484427 CO41

يريدان المحددا المال بداريا المدارية بملطرا لتعالمه

#### United States Department of the Interior Bureau of Land Management DIV OF LANDS, MINRLS & ENERGY ONE N CENTRAL AVE PHOENIX, AZ 85004 -4427 Phone: 602-417-9200

Receipt

No:

4327527

Transaction #: 4444147 Date of Transaction: 12/06/2018

#### CUSTOMER:

GARY STOUT PO BOX 3544 WICKENBURG,AZ 85358-3544 US

LINE #	QTY	DESCRIPTION	REMARKS	UNIT PRICE	TOTAL
1	1.00	LOCATABLE MINERALS / MINING CLAIMS- NOT NEW-UNADJUD,ONE AUTH NO. ONLY / MINING CLAIM MONEY RECEIVED CASES: AMC446520/\$30.00	POL 2018/2	- n/a -	30.00
			TOTA	AL:	\$30.00

		PAYMENT INFORMATION		
1	AMOUNT:	15.00	POSTMARKED:	N/A
	TYPE:	CHECK	RECEIVED:	12/06/2018
	CHECK NO:	25088945455		
	NAME:	STOUT, GARY PO BOX 3544 WICKENBURG AZ 85358-3544 US		
2	AMOUNT:	15.00	POSTMARKED:	N/A
	TYPE:	CHECK	RECEIVED:	12/06/2018
	CHECK NO:	25088945477		
	1 1	STOUT, GARY		
		PO BOX 3544 WICKENBURG & 7 85358-3544 US		
		WICKENBURG AZ 85358-3544 US		

#### REMARKS

This receipt was generated by the automated BLM Collections and Billing System and is a paper representation of a portion of the official electronic record contained therein.

			GI		AMCC	149094
Form 3830-2 (January 2017)	UNITED STAT DEPARTMENT OF THI BUREAU OF LAND MA	E INTERIOR		MU	FORM AP	
	MAINTENANCE FEE WAIVE	R CERTIFICA		10.	OMB NO. Expires: Janu	
	SEE INSTRUCTIONS	ON PAGE 2				146520
			1 2 4 1 4	[		110320
The undersigned and all of America on September The undersigned have puthe undersigned must file The undersigned undersigned undersigned undersigned undersigned undersigned undersigned intent to hold for these s The undersigned unders	is filed for the assessment year beginn related parties owned ten or fewer min er 1, <b>2018</b> . erformed the assessment work required e an affidavit of assessment work with tand that if the assessment work obligan reciting this condition must be recorded tand that mill and tunnel sites may also ites is required to be filed with the BLM tand and acknowledge that pursuant to I may result in a fine of up to \$250,000, or tunnel sites for which this waiver fr	hing claims, mill, I by law for each n the Bureau of Lan tion has not yet co ed by the Decembe be listed on this w M by the Decembe 43 U.S.C. 1212 ar a prison term not	or tunnel sites located nining claim listed pr ad Management (BLM ome due under 30 U.S er 30th following the waiver and be waived er 30th following the f nd 18 U.S.C. 1001, th t to exceed five years,	and mainta ior to filing f) by the De .C. 28 (for the filing of this from paym filing of this e filing or ro or both.	ained on Federal lands in t this waiver and understan ecember 30th following th those claims in their first a s waiver. ent of the maintenance fee s waiver. ecording of a false, fictitio	d that by filing this for e filing of this waiver. assessment year only), e, and that a notice of
	CLAIM OR SITE NAME	3	/	BLM	A RECORDATION SE	RIAL NUMBER
SUPERCO	OP			AMC	449094	
DOMINGO'S			-		446520	
•						
					H	8
					m L	Þ
					N NN X	N RO
0.					D 00	J'm
he owner(s) (claimants) of	f the above mining claims and sites are	:			P 2	
GARY	STOUT		Gau	u St	out a	2
	Owner's Name - Please Print)				(Owner's Signature)	- N
P.O. BOX :	3544		WICKENB	URC	AZ.	85358
	(Owner's Mailing Address)		(C	City)	(State	) (Zip Code)
(	Owner's Name - Please Print)				(Owner's Signature)	
	(Owner's Mailing Address)		(0	City)	(State	) (Zip Code)
(	Owner's Name - Please Print)				(Owner's Signature)	
	(Owner's Mailing Address)		(0	City)	(State	) (Zip Code)
	· · · · · · · · · · · · · · · · · · ·	~				
(	Owner's Name - Please Print)	USZ N	TERE	)	(Owner's Signature)	
	(Owner's Mailing Address)	S	FP 05 2018 (	City)	(State	e) (Zip Code)
	(o miler b maning manifest)				<b>x</b>	(mp cout)

4

449094 446520

NOTICE OF INTENTION TO HOLD MINING CLAIMS/SITES When Recorded Return Document to: Gary Stout	BLM	PHOE	7618 JU	BLW AZ
PO Box 3544 Wickenburg, Arizona 85358	Date Stamp	NIX.	IN 28	RECEI
		ARIZ	υ	VED
Check here if this is a change of address. Telephone: <u>928-514-1246</u>		ZON/	3	Tr to
E-mail Address: rawgold1958@gmail.com	Land		8	in:

I (We) intend to hold the claims(s) and/or site(s) listed below for the calendar year 20\_18, and I (We) have filed or will file a Notice of Intent to Hold in the county where the claim (s) is located.

Reason for filing a Notice of Intent to Hold instead of an assessment work filing (check one):

- Maintenance fee was paid to maintain claim(s) during this assessment year.
- Mill or tunnel sites.

日日 Claim(s) was located during the current assessment year.

BLM has deferred assessment work (attach copy of decision granting deferment, or pending petition for X deferment including date petition was filed.)

Line No.	AMC NUMBER	CLAIM/SITE NAME	COUNTY RECORDER DATA (If available)	TWP	RNG	SEC
1	446520	Domingo's Gold # 5		7 North	4 West	24
2						
3						
4						
5						
6						
7						
8						
9						
10						

#4199940

Form: MCF110 Revised July 2014 Page 1 of 2 JUL 0 2 2018 RAM

NOTICE	OF	INTENTION	то	HOLD	MINING	CLAIMS/SITES
page 2						

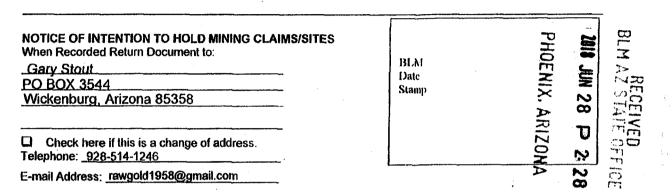
٢,

page 2	BLM Date Stamp	BLM AZ STATE OFFICE 2018 JUN 28 P 2: 28 Phoenix, Arizona
1. State of Arizona, County ofMaricopa      2. I (Name)Gary Stout      3. Reside at (Address) PO Box 3544      City WickenburgCounty Maricopa      say that I am a citizen of the United States, more tha      notice, subject to the provisions and penalties of 18 I      statements with the United States, are true and correct      4. Owner's name and address (If not shown in Items	In eighteen years of age, that U.S.C. 1001 pertaining to the ect according to the best of m	filing of false, fictitious, or fraudulent
5. Dated: <u>6-21-18</u> Signature: <u>Gau</u> Bureau of Land Management Arizona State Office www.blm.gov/az	No. of Claims:	_Init

Form: MCF110 Revised July 2014 Page 2 of 2

This form is available from the Arizona Geological Survey and may be reproduced.

449*0*94 446520



I (We) intend to hold the claims(s) and/or site(s) listed below for the calendar year  $20_{19}$ , and I (We) have filed or will file a Notice of Intent to Hold in the county where the claim (s) is located.

Reason for filing a Notice of Intent to Hold instead of an assessment work filing (check one):

Maintenance fee was paid to maintain claim(s) during this assessment year.

Mill or tunnel sites.
 Claim(s) was locate

Claim(s) was located during the current assessment year.

BLM has deferred assessment work (attach copy of decision granting deferment, or pending petition for deferment including date petition was filed.)

Line No.	AMC NUMBER	CLAIM/SITE NAME	COUNTY RECORDER DATA (If available)	TWP	RNG	SEC
1	AMC449094	Super Coop	2018-000443	8N	3W	4
2						
3						
4						
5						
6						
7			· · · · · · · · · · · · · · · · · · ·			
8						
9				·		
10			<u> </u>			

Form: MCF110 Revised July 2014 Page 1 of 2

page 2	CLAIMS/SITES BLM Date Stamp	PHOENIX, ARIZONA	NS
		· · · ·	
1. State of Arizona, County of			
2. I (Name) Gary Stout	· · · · · · · · · · · · · · · · · · ·		
3. Reside at (Address) PO Box 3544 City Wickenburg County Marie			·
say that I am a citizen of the United States, m notice, subject to the provisions and penalties statements with the United States, are true a	s of 18 U.S.C. 1001 nertaining I	to the filing of false. ficuli	ous, or frauduler
4. Owner's name and address (If not shown i 5. Dated: 6-21-18 Signature: 6	in Items 1-3 above)S		
· · · · · · · · · · · · · · · · · · ·	in Items 1-3 above) SA	<u>+ME</u> x \$10 = 	

· ,

× ,

Form: MCF110 Revised July 2014 Page 2 of 2

This form is available from the Arizona Geological Survey and may be reproduced.

\_





BUREAU OF LAND MANAGEMENT I N. CENTRAL ANE. # 800 PHOENIX, AZ. 85004

き

85004-442700

" \$

#### United States Department of the Interior Bureau of Land Management DIV OF LANDS, MINRLS & ENERGY ONE N CENTRAL AVE PHOENIX, AZ 85004 -4427 Phone: 602-417-9200

Receipt

No:

4199940

**Transaction #:** 4314820 **Date of Transaction:** 06/28/2018

#### CUSTOMER:


GARY STOUT PO BOX 3544 WICKENBURG,AZ 85358-3544 US

LINE #	QTY	DESCRIPTION	REMARKS	UNIT PRICE	TOTAL
1	1.00	LOCATABLE MINERALS / MINING CLAIMS- NOT NEW-UNADJUD,ONE AUTH NO. ONLY / MINING CLAIM MONEY RECEIVED CASES: AMC449094/\$20.00	NOI 2018/2 WAV	- n/a -	20.00
			TOTA	AL:	\$20.00

	· · · · · · · · · · · · · · · · · · ·	PAYMENT INFORMATION		
1	AMOUNT:	10.00	POSTMARKED:	N/A
	TYPE:	CHECK	RECEIVED:	06/28/2018
	CHECK NO:	25088927343		
		STOUT, GARY PO BOX 3544 WICKENBURG AZ 85358-3544 US		
2	AMOUNT:	10.00	POSTMARKED:	N/A <sup>·</sup>
	TYPE:	CHECK	RECEIVED:	06/28/2018
	CHECK NO:	25088927354		
		STOUT, GARY PO BOX 3544 WICKENBURG AZ 85358-3544 US		

# REMARKS

This receipt was generated by the automated BLM Collections and Billing System and is a paper representation of a portion of the official electronic record contained therein.



Form: MCF110 Revised July 2014

MAR 0 2 2018

Page 1 of 2

NOTICE OF INTENTION TO HOLD MINING CLAIMS/SITES When Recorded Return Document to: Gary Stout PO BOX 3544 Wickenburg, Arizona 85358	BLM Date Stamp	PHOENIX, AP	2018 FEB 2.5	ALCIA BLUIN
Check here if this is a change of address. Telephone: <u>928-514-1246</u>				J
E-mail Address: rawgold1958@gmail.com	L		<u>-9</u>	~~~~~~~~~~~~~~~~~~~~~~~~~~~~~~~~~~~~~~~

I (We) intend to hold the claims(s) and/or site(s) listed below for the calendar year 2018, and I (We) have filed or will file a Notice of Intent to Hold in the county where the claim (s) is located.

- Reason for filing a Notice of Intent to Hold instead of an assessment work filing (check one):
  Maintenance fee was paid to maintain claim(s) during <u>this</u> assessment year.
  Mill or tunnel sites.
  Claim(s) was located during the current assessment year.

- Claim(s) was located during the current assessment year.
- BLM has deferred assessment work (attach copy of decision granting deferment, or pending petition for deferment including date petition was filed.)

Line No.	AMC NUMBER	CLAIM/SITE NAME	COUNTY RECORDER DATA (If available)	TWP	RNG	SEC
1	AMC449094	Super Coop	2018-000443	8N	3W	4
2						
3						
4						
5						
6						
7						
8						
9						
10						

NOTICE OF INTENTION TO HOLD MINING CLAI page 2	MS/SITES			<u> </u>	ŋ
		BLM Date Stamp		2018 FEB 25 P 1: 5	
	·			2	
1. State of Arizona, County of <u>Yavapai</u>					
2. I (Name)Gary Stout			_		
3. Reside at (Address) PO Box 3544					
City <u>Wickenburg</u> County Maricopa	State AZ	Zip <sup>85358</sup>	beina d	lulv sworn	depose and
say that I am a citizen of the United States, more than notice, subject to the provisions and penalties of 18 statements with the United States are the statements are the	USC 1001 n	ars of age, tha ertaining to the	t all of the fa	icts set forth	h in this
statements with the United States, are true and corr	ect according t	o the best of n	ny knowledge	e, informati	ion and belief.
4. Owner's name and address (If not shown in Items	s 1-3 above), _	······			
5. Dated: 2-22-18 Signature: Gary St	tout				<b>Wetherson (1997)</b>
l. I					
	No. of Cla	ims:	x \$10 -		
Bureau of Land Management Arizona State Office	Check No:		Init. $4$		
www.blm.gov/az	Receipt No	iINIAC	3745	ji V	
	For BLM Us		<u> </u>		
					•

Form: MCF110 Revised July 2014 Page 2 of 2 \*

This form is available from the Arizona Geological Survey and may be reproduced.

GARY STOUT P.O. BOX 3544 WICKENBURG, AZ.

85358 RECEIVED

2018 FEB 26 P 1:51

PHOENIX, ARIZONA

U.S. POSTAGE PAID WICKENBURG, AZ 85390 FEB 22, 18 AMOUNT \$0.50 FEB 22, 18 AMOUNT \$0.50 FEB 22, 18 AMOUNT \$0.50 FEB 22, 18 AMOUNT

BUREAU OF LAND MANAGEMENT I NORTH CENTRAL AVE., SUITE 800 PHOENIX, AZ. 85004

95004-442700

#### United States Department of the Interior Bureau of Land Management DIV OF LANDS, MINRLS & ENERGY ONE N CENTRAL AVE PHOENIX, AZ 85004 -4427 Phone: 602-417-9200

Receipt

No:

4098745

Transaction #: 4211231 Date of Transaction: 02/27/2018

#### CUSTOMER:

GARY STOUT PO BOX 3544 WICKENBURG,AZ 85358-3544 US

LINE #	QTY	DESCRIPTION	REMARKS	UNIT PRICE	TOTAL
1	1.00	LOCATABLE MINERALS / MINING CLAIMS- NOT NEW-UNADJUD,ONE AUTH NO. ONLY / MINING CLAIM MONEY RECEIVED CASES: AMC449094/\$10.00	NOI 2018/1	- n/a -	10.00
			ΤΟΤΑ	AL:	\$10.00

		PAYMENT INFORMATION		
1	AMOUNT:	10.00	POSTMARKED:	N/A
	TYPE:	CHECK	RECEIVED:	02/26/2018
	CHECK NO:	24521871497		
	NAME:	STOUT, GARY PO BOX 3544 WICKENBURG AZ 85358-3544 US		

#### REMARKS

This receipt was generated by the automated BLM Collections and Billing System and is a paper representation of a portion of the official electronic record contained therein.

# NOTICE!!

# These documents have been scanned!

Do not place un-scanned documents beneath this notice!

# Do not remove this notice from this file!

GPO Jacket No. 560-102 Print Order 61540 Rise Business Services, LLC Job=AZ15 7/9/2019

# Box Number= AZ15152

### 

#### Claim Begin-End: AMC449094-AMC449094

## 5 Miscellaneous



AZ15152-16 AMC448714-AMC449477

# NO DOCUMENTS FOUND

NO DOCUMENTS FOUND NO DOCUMENTS FOUND

# NOTICE!!

# These documents have been scanned!

Do not place un-scanned documents beneath this notice!

Do not remove this notice from this file!

GPO Jacket No. 560-102 Print Order 61540 Rise Business Services, LLC Job=AZ15 7/9/2019

Box Number= AZ15152

Claim Begin-End: AMC449094-AMC449094

**6 Location Notices-Amendments and Supporting Documents** 



AZ15152-16 AMC448714-AMC449477

Data Entered: 2/14/18 RAM	MTP Checked By: $2/14/18$ R
1/11/	GEO Checked By: 2/14/18 P
EAD SERIAL NUMBER: AMC 440	1 <u>[]</u> thru AMC
NUMBER OF CLAIMS & TYPE:	CHARGES:
	Processing Fee @ \$20 = \$ 20
PLACER	Location Fee @ \$37 = \$ 37
ASSOCIATION PLACER	Maintenance Fee @ \$155 = \$ /55
MILL SITE	Add'l Maint Fee for Assoc Placer = \$
TUNNEL SITE	SUBTOTAL \$
TOTAL ACREAGE: Per Claim	Other Fees \$
(Placer Only)	Other Fees \$ Defi
NUMBER OF LOCATORS:	TOTAL \$ AA
	OTHER [ ]
ECONVEYED MINERALS ON BLM LAND REQUIRE	N/A []
	OID [ ] PVT MINERALS [ ] WITHDRAWN LANDS [ ]
	52 bounds description provided
	wided the north / South "pitch (250
	entities the chim location. 3
sith the drawing id	rest paye of noticetor fie.
] Claimant acknowledges that portions of the follow	ring claim(s) site(s) may be void or voidable. Covrect map
rinted Name of Claimant	Signature of Claimant

ING CLAIM	STATUS RE RT
Data Entered: 2/19/18 Ram_ LEAD SERIAL NUMBER: AMC 44909	$\begin{array}{c c} \text{MTP Checked By:} & 2/14/18 Ram \\ \text{GEO Checked By:} & 2/14/18 Ram \\ \end{array}$
NUMBER OF CLAIMS & TYPE:         LODE      PLACER      ASSOCIATION PLACER      MILL SITE      TUNNEL SITE      TOTAL ACREAGE:      (Placer Only)      NUMBER OF LOCATORS:	CHARGES:Processing Fee @ $$20 = $ 30$ Location Fee @ $$37 = $ 311$ Maintenance Fee @ $$155 = $ 155$ Add'l Maint Fee for Assoc Placer = \$SUBTOTALSUBTOTALOther FeesOther FeesTOTALSUAC
DOCUMENTS RECEIVED VIA :    Over-the-Counter []      LEGAL DESCRIPTION:    T      T    R      T    R      T    R      T    R      T    R      T    R      T    R      T    R	Mail [X]    TIMELY FILED: Yes [X]    No []      SEC
	G ORDER FROM 1944 TO 1993:
[ ] Claimant acknowledges that portions of the following clair	n(s) site(s) may be void or voidable.
Printed Name of Claimant	Circulture of Claimant
**************************************	JUDICATION************************************

2018-0004443 NML 01/26/2018 02:06: Leslie M. Hoffman OFFICIAL RECORDS OF YAVAPAI COUNTY \$10.00 GARY STOUT

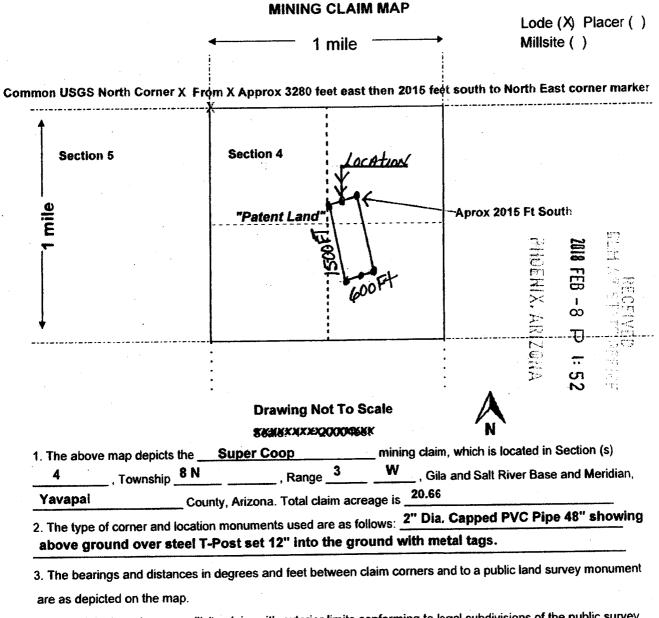
AHCUUQQU

LOCATION NOTICE FOR LODE MINING CLAIM      Amendment    BLM Serial #	2018 FEB - 8 12 1:5
NOTICE IS HEREBY GIVEN that theSuper Coop    Datc       lode mining claim has been located    Datc      byGary Stout    whose current mailing    address is PO Box 3544      Wickenburg, Arizona 85358	FEB - 8 JO I: 5
Indemining claim has been located      by    Gary Stout      whose current mailing      address is    PO Box 3544      Wickenburg, Arizona 85358      The general course of this claim is North to South @ 25 Degrees Pitch and it is situated in _      County, Arizona. This claim is 1500    feet in length and600      feet in wi      20.66    Total Claim Acreage. This claim runs from the location monument on which this      is needed on the centerline of the claim approximately    1500    feet in a _South	
Indemining claim has been located      by    Gary Stout    whose current mailing      address is    PO Box 3544      Wickenburg, Arizona 85358      The general course of this claim is North to South @ 25 Degrees Pitch and it is situated in _      County, Arizona. This claim is 1500    feet in length and600    feet in wi      20.66    Total Claim Acreage. This claim runs from the location monument on which this is posted on the centerline of the claim approximately 1500    feet in a _Southdirect	
address is PO Box 3544      Wickenburg, Arizona 85358      The general course of this claim is North to South @ 25 Degrees Pitch and it is situated in _      County, Arizona. This claim is 1500 feet in length and 600 feet in wi      20.66 Total Claim Acreage. This claim runs from the location monument on which this is posted on the centerline of the claim approximately 1500 feet in a South direct	
address is PO Box 3544      Wickenburg, Arizona 85358      The general course of this claim is North to South @ 25 Degrees Pitch and it is situated in _      County, Arizona. This claim is 1500 feet in length and 600 feet in wi      20.66 Total Claim Acreage. This claim runs from the location monument on which this      is posted on the centerline of the claim approximately 1500 feet in a South direct	
Wickenburg, Arizona 85358      The general course of this claim is North to South @ 25 Degrees Pitch and it is situated in _      County, Arizona. This claim is 1500 feet in length and 600 feet in with 20.66 Total Claim Acreage. This claim runs from the location monument on which this is posted on the centerline of the claim approximately 1500 feet in a South direct	
County, Arizona. This claim is <u>1500</u> feet in length and <u>600</u> feet in wi 20.66 Total Claim Acreage. This claim runs from the location monument on which this is posted on the centerline of the claim approximately <u>1500</u> feet in a <u>South</u> direct	$\sim N_{\rm c}$
County, Arizona. This claim is $1500$ feet in length and $600$ feet in with 20.66 Total Claim Acreage. This claim runs from the location monument on which this is posted on the centerline of the claim approximately $1500$ feet in a South direct	Yavapai
20.66 Total Claim Acreage. This claim runs from the location monument on which this nested on the centerline of the claim approximately 1500 feet in a South direct	<i>r</i> idth.
is nected on the centerline of the claim approximately 1500 feet in a South direct	s location notice
is posted on the centerine of the claim approximately	tion to the
300 Feet cust in a East direction to the East end line. This	s claim is marked by six
end line and 300 Feet feet in a East direction to the East end line. This	
monuments, one at each corner and one at the center of each end line of the claim.	Township 8N
The location monument on which this notice is posted is situated within Section 4	encompasses portions
, Range <u>3</u> , Gila Salt River Base and Meridian, Arizona and this claim	NE 1/4 and
of the following quarter section(s), section(s), Township(s) and Range(s) SW 1/4 SW 1/4 NW 1/2 NW1/4 SE1/4 and E1/2 NW 1/4 SE 1/4 T8N R3W Sec 4 Gila Salt River Base – Y	'avapai County, Arizona
Gila Salt River Base and Meridian, Arizona.	
the transferred and an another and an another and an	nd additional information
North East Corner Marker is approx 3200 Fe	et west and 2010 court
of the Common USGS Corner Marker / Line Sections 4& 5 T8N R3W Section 4 Salt and	Gila Base Yavapai, County A
The above information is show	
DATED AND POSTED on the ground this 15 <sup>TH</sup> , day of JANUARY, 2018.	
Print Name(s) Gary Stout	
Signature(s) <u>Gary Staut</u>	

- 3

ŧ

This form is available from the Arizona Geological Survey and may be reproduced



4. If the claim is a placer or millsite claim with exterior limits conforming to legal subdivisions of the public survey, provide a legal description of the claim <u>See Attached Google Earth Shot for Visual Locations</u>

Form MCF100a Revised July 2014 155

\_0

This form is available from the Arizona Geology Survey and may be reproduced.

#### DEPARTMENT OF INTERIOR BUREAU OF LAND MANAGEMENT

#### Input Parameters for Geographic Report with Land

System Id = CR

Admin State = AZ

Geo State =

#### Casetype Begins With

#### Case Disp Txt = AUTHORIZED, CANCELLED, EXPIRED, PENDING, REJECTED, VOID, WITHDRAWN

Mer Twp Rng =

Section =

Mtrs = 14 0080N 0030W 004, 14 0080N 0030W 999

Commodity =

Commodity Txt =

Pending Org =

Pend Org Decode =

Total Rows Returned: 7

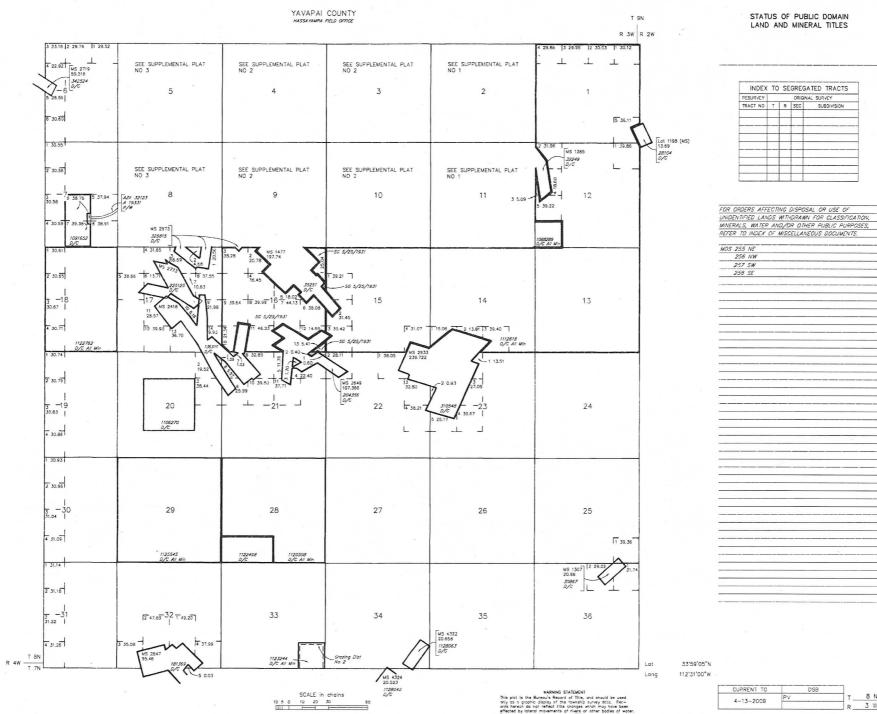
NO WARRANTY IS MADE BY BLM FOR USE OF THE DATA FOR PURPOSES NOT INTENDED BY BLM RUN TIME: 09:07 AM

Adm State: AZ


#### UNITED STATES DEPARTMENT OF INTERIOR BUREAU OF LAND MANAGEMENT GEOGRAPHIC REPORT WITH LAND Sorted by Serial Number

Serial Number: AZA 019331 Total Case Acres: 25.000			
CasetypeCase Disp14282201AUTHORIZED	0080N 0030W	SectSur TypSur NumSuff004ALIQ LOTS	SubdivisionAct PendSWNW;2,3,5;
Serial Number: AZA 024160 Total Case Acres: 1.000			
CasetypeCase Disp14293200EXPIRED	0080N 0030W	SectSur TypSur NumSuff004FF1	SubdivisionAct PendPORTION OF;
Serial Number: AZA 032123 Total Case Acres: 41.210			
CasetypeCase Disp14281007AUTHORIZED	0080N 0030W	<u>Sect</u> <u>Sur Typ</u> <u>Sur Num</u> <u>Suff</u> 004 ALIQ LOTS	SubdivisionAct PendSWNW;2,3,5;
Serial Number: AZA 035151 Total Case Acres: 1.000			
CasetypeCase Disp14293200PENDING	0080N 0030W	<u>Sect</u> <u>Sur Typ</u> <u>Sur Num</u> <u>Suff</u> 004 FF	SubdivisionAct PendPORTION OF;
Serial Number: AZA 035872 Total Case Acres: 1.000			
CasetypeCase Disp14380913EXPIRED	0080N 0030W	<u>Sect</u> <u>Sur Typ</u> <u>Sur Num</u> <u>Suff</u> 004 MNR	Subdivision  Act Pend    SWNW,NWSW;

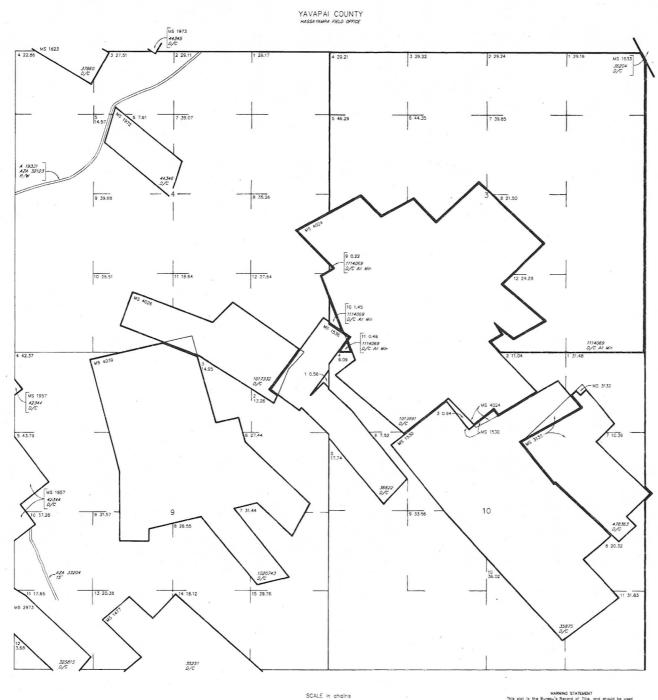
#### TOWNSHIP 8 NORTH RANGE 3 WEST OF THE GILA AND SALT RIVER MERIDIAN, ARIZONA



This plot is the Bureou's Record of Title, and should be used miny as a graphic display of the township survey data. Re-ords herean do not reflect tills congese which may have been effected by lateral movements of rivers or other bodies of wate Refer to the codestral surveys for official survey information.



#### TOWNSHIP 8 NORTH RANGE 3 WEST OF THE GILA AND SALT RIVER MERIDIAN, ARIZONA



5 0 5 10

20

WARNING STATEMENT This plot is the Bureou's Record of Tills, and should be used any as a graphic display of the fermatilia survey jota. Receffected by lateral movements of rivers or other bodies of waters. Refer to the codastrol survey for difficult anney information. STATUS OF PUBLIC DOMAIN LAND AND MINERAL TITLES

MTP		
SUPPL	SECS	3,4,9,10

RESURVEY		ORIGINAL SURVEY		
RACT NO	T	R	SEC	SUBDIVISION
	-	-	++	
	-			
		-		
	-	-		
		-	+-+-	

FOR ORDERS AFFECTING DISPOSAL OR USE OF UNIDENTIFIED LANDS MITHORAMN FOR CLASSIFICATION, MINERALS, WATER AND/OR OTHER PUBLIC PURPOSES, REFER TO INDEX OF MISCELLANEOUS DOCUMENTS.

MDS 255 NF	
MDS 255 NE 256 NW	

			NO 2
CURRENT TO	DSB		
4-13-2009	PV	Τ_	8 N
4-13-2009		R	3 W

10 0

GARY STOUT P.O.BOX 3544 WICKENBURG, AZ. 85358



BUREAU OF LAND MANAGEMENT 1N. CENTRAL ANE., SUITE # 800 PHOENIX, AZ. 85004

85004-442700

REMERTER OFFICE 2018 FEB - 8 P 1: 51 Phoenix, Arizona